Flying Scot Class 4 - Addendum A

Amended Course Description for Class 4


Class 4 Long Course (4L) – Taking all marks to port, head from the Starting Line to the Harbor Hill Mark ("HH"), to the Green Buoy CG"1" (Roostertail Mark) near the Roostertail, back to the Harbor Hill Mark ("HH"), back to the Green Buoy CG"1" (Roostertail Mark), on to the Gar Wood Mark, to the West End Buoy CG "RGN", to the Finish Line, crossing in the same direction as the start (upstream). Approximate distance 1.89 miles (3.04km)

Note that there may be a tetrahedron in the vicinity of the West End Buoy CG "RGN", but this is not a mark of the course unless "RGN" is missing – refer to SI 10. Class 4.

Class 4 Short Course (4S) – Taking all marks to port,head from the Starting Line to the Harbor Hill Mark ("HH"), to the Green Buoy CG"1" (Roostertail Mark) near the Roostertail, back to the Harbor Hill Mark ("HH"), back to the Green Buoy CG"1" (Roostertail Mark)I, to the Finish Line, crossing in the opposite direction as the start (downstream). Approximate distance 1.54 miles (2.49km)

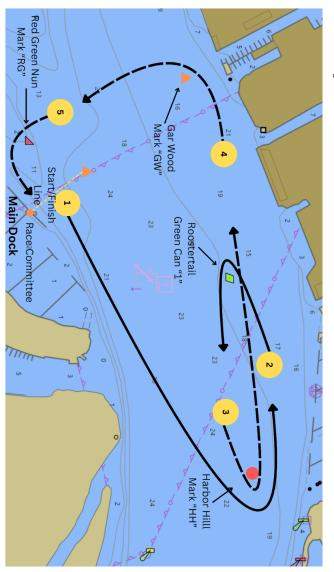
Approximate Mark Locations:

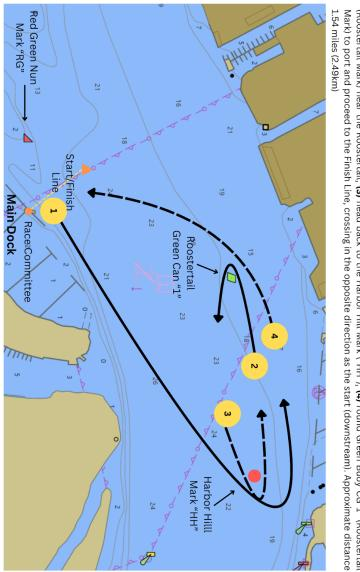
42* 21.10 N	82* 58.58 W	
42°21'17.1"N	82°58'05.5"W	
42°21'13.7"N	82°58'25.1"W	
42* 21.04 N	82* 58.74 W	
Scott Middle Ground Upper Junction Buoy		
N 42 21.033	82 58.622 W	
	42°21'17.1"N 42°21'13.7"N 42* 21.04 N	



Class 4 Long Course (4L) :

Note that there may be a tetrahedron in the vicinity of the West End Buoy CG "RGN", but this is not a mark of the course unless "RGN" is missing - refer to SI 10. Class 4.





Class 4 Short Course (4S): Taking all marks to port, **(1)** head from the Starting Line to the Harbor Hill Mark ("HH"), **(2)** proceed to the Green Buoy CG"1" (Roostertail Mark) near the Roostertail, **(3)** head back to the Harbor Hill Mark ("HH"), **(4)** round Green Buoy CG"1" (Roostertail