2024 BCYC Weekend Series Sailing Instructions

Rules

The races will be governed by: *The Racing Rules of Sailing for 2021-2024 (RRS)*, the prescriptions of the US Sailing, the Notice of Race and by these Sailing Instructions.

Notice to Competitors

Notices will be posted on the Bay City Yacht Club Website.

Changes in Sailing Instructions

Any changes in the *Sailing Instructions* will be posted no later than 24 hours prior to racing on one or more of the following media: direct email, yachtscoring.com, or the "BCYC Sailing" Facebook page.

Yachts and Equipment

All yachts shall carry the items listed below in addition to all Government required equipment.

Bucket: Each yacht shall carry at least 1 sturdy bucket of at least two gallons (8 liters) capacity with a lanyard attached.

Cockpit Knife: Each yacht shall carry a strong, sharp knife, sheathed and securely restrained which is readily accessible from the deck and/or cockpit.

Communication: Each yacht shall carry a VHF radio with channels 9, 16, 22A and 72.

Compass: Each yacht shall have a permanently mounted magnetic compass independent of the boat's electrical system suitable for steering at sea.

Light: It is strongly recommended that each crewmember carry a personal light if sailing after dark.

Flotation Devices: Each crewmember shall wear a U.S. Coast Guard approved PFD at all times while underway, unless the Person-In-Charge directs they may be put aside. A lifejacket can save your life, but only if you wear it.

Throwables: Each yacht shall carry at least one U.S. Coast Guard approved throwable floatation device that is readily available, in good and serviceable condition with a whistle attached.

<u>Signals</u>

International code flags and audible sounds shall be as prescribed by the RRS and/or as modified by these instructions with the exception of Fleet flags which will be colored BCYC M&J flags assigned as follows:

2 Fleet Start Option

Fleet/Start One: Red - All multihulls

Fleet/Start Two: Blue - Jib & Main and Spinnaker monohulls

3 Fleet Start Option

Fleet/Start One: Red - All multihulls

Fleet/Start Two: Blue - Jib & Main monohulls Fleet/Start Three: Yellow - Spinnaker monohulls

All yachts shall monitor Ch. 72 prior to the start of all races for hails from the on-water RC regarding the race and weather-related issues. The RC will conduct the start on Ch. 72 once the anchor is set and the fleet is notified. All yachts shall monitor Ch. 72during the race to receive hails from the RC or to hail the RC.

Racing Area

The Racing Area shall be in Saginaw Bay extending north to Tawas Bay using selected government aids-to-navigation and the buoys in the BCYC racing circle with starts beginning at 'S' unless otherwise designated in these instructions. **Course diagrams are at the end of the Sailing Instructions.**

Fleets

Yachts may elect to race in a mono Jib & Main or Spinnaker class, Multihull or beach cat class. Yachts must declare which fleet they will be racing prior to the first warning signal.

If a yacht declares they will not be using a spinnaker, they may race using their Main & Jib rating. This declaration should be made prior to the start of the season. If an exception is desired after the season has begun, or for a single race, the request must be submitted in writing to the rear commodore by the Wednesday prior to the race.

Starts

All starts will follow RRS Part 3 sec. 26 *Starting Races* using the sequence detailed in the **Signals** section of these instructions. (a.k.a. - 5-minute rolling starts)

Flag and S	Sound	Minutes before Star				
class flag up:	1 sound	5				
P flag up:	1 sound	4				
P flag down:	1 sound	1				
class flag down:	1 sound	0				
	class flag up: P flag up: P flag down:	P flag up: 1 sound P flag down: 1 sound				

The starting line will be between a staff displaying an orange flag on the Race Committee boat and the starting mark.

If no RC is available, the start sequence will be conducted via radio on Ch. 72. A starting line will be set using an inflatable buoy. The Fleet Captain or <u>designee</u> will initiate the start sequence and decide if one or two starts are necessary based on the make-up of the race fleet. If there is sufficient participation in the cruising class, they will start separately, otherwise there will be one monohull start followed by one multihull start. All beach cats and multihulls will start together. Regardless of the start sequence, each class (cruising and spinnaker, multihulls and beach cats) will be scored separately. The timing sequence of the radio start is identical to the one outlined above <u>except</u> no flags will be used and the '1 sound' will be heard via radio when the RC says "MARK!".

The starting area is defined as the rectangle on the pre-start side of the starting line extending 150 feet back from the starting line and extending 150 feet on both ends of the starting line. After the first preparatory signal all yachts must stay out of the starting area except those yachts whose preparatory signal has been signaled.

Recalls

Individual recalls will be signaled in accordance with RRS 29.1 but altered such that the "X" flag will not be raised. Instead, the Race Committee will announce premature starters on Ch. 72. However, the onus to start properly and listen for OCS announcements remains with each individual yacht.

General Recalls

General Recalls will be made in accordance with RRS 29.2 except altered such that the first substitute flag will stay up until any remaining fleets have started. The recalled fleet will re-start after all other fleets have started. Subsequent recalled fleets will re-start in the order they were recalled.

The Finish

The finish line is between a staff displaying an orange flag on the Race Committee boat and the last mark posted. Upon finishing, each yacht must record her finish time. The RC asks each finisher to attempt to record the name of the boats finishing immediately ahead and behind whenever possible.

If no RC is on station at the finish mark each yacht is required to record their GPS finish time. Yachts must finish within 100 feet of the finish mark when the bow crosses a plane perpendicular to the last rhumb line.

Withdrawal

A yacht which retires from a race is asked to notify the Race Committee either before leaving the racecourse area or, if that is impossible, immediately after arriving at shore.

<u>Awards</u>

The Sailing Committee has scheduled **7** *individually scored* races for the season – there will be no season championship award.

Scoring

All races will be scored using the PHRF Time on time formula of 650/(550+PHRF). The result of this formula, for each boat, will be multiplied by the elapsed time for each boat to determine the corrected times.

Outside Assistance

The use of drones to gain advantage on the racecourse is prohibited under rule 41.

Protests

The BCYC Pre-Protest Arbitration process will be used for all protests. **See Appendix Z for specific details of the BCYC Pre Protest Arbitration Process**.

A protesting boat shall inform the Race Committee at their earliest opportunity, but not later than 30 minutes after finishing the race, of their intent to lodge a protest. If the race committee is not responsive or available, the protest may be lodged with a BCYC Race Authority listed below *BEFORE* 19:00 on the day which the protest incident occurred with the exception of the Tawas Night Race. For that race, the time limit is 12:00 the day after the start of the race. Failure to notify BCYC Race Authorities of a protest before these time limits will result in the protest being invalid.

If you are unable to reach the race committee or a BCYC Race Authority on the water, you may also leave a voice mail on one of the following person's mobile numbers, **but it still MUST be done before the time limits set forth above for the protest to be valid.**

These individuals are:

Terry Hart - Rear Commodore, 989-598-0849; Grant Hilger - Event Admin 989-615-1654.

If you have made notification within the required time limit but are unable to make it to turn in your protest *on the correct form* within that time limit, the onus is on YOU to make sure it gets into the hands of one of the BCYC Race Authorities no later than 19:00 the day after the incident. Failure to do so will result in the protest being invalid.

If the protestee has not acknowledged their involvement in the protest within the time limits outlined above by contacting Race Committee or a BCYC Race Authority, a Race Authority will attempt to

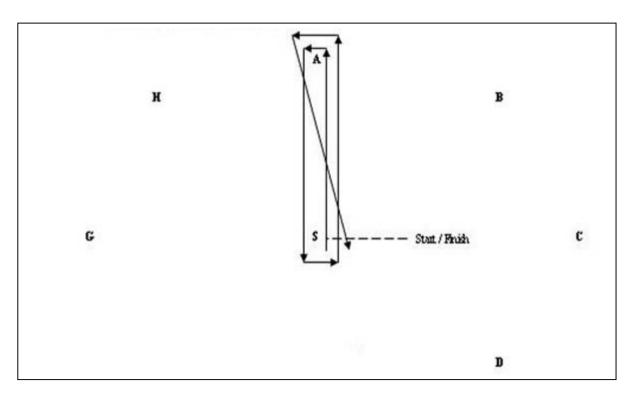
contact them as outlined in Appendix Z herein. The BCYC Pre-Protest Arbitration, or a formal protest hearing if necessary, will be held no later than one week from the event in which the protest is lodged unless otherwise agreed to by all parties. Note that a Pre-Protest Arbitration may not always occur on the day of the incident.

COURSE DIAGRAMS

NOTE: Some courses are not on the schedule but are included to allow shortening options.

Course 1: Short Windward/Leeward = 5.0 nm

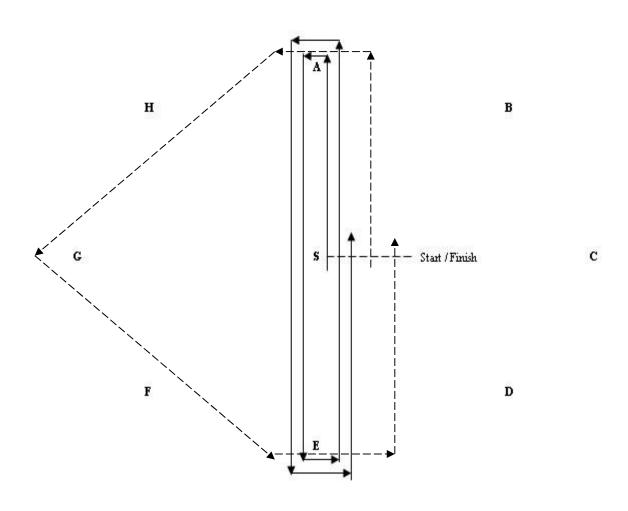
Example is course 1A for N wind



Course	Start	1	2	3	Finish	
Α	S	Ар	Sp	Ap	S	
В	S	Вр	Sp	Вр	S	
С	C S		Sp	Ср	S	
D	S	Dp	Sp	Dp	S	
E	S	Еp	Sp	Ep	S	
F	S	Fp	Sp	Fp	S	
G	S	Gp	Sp	Gp	S	
Н	S	Нр	Sp	Нр	S	

Course 2: Long Windward/Leeward = 10.0 nm spin/multi, 6.0 nm cruising

Example is course 2A for N wind

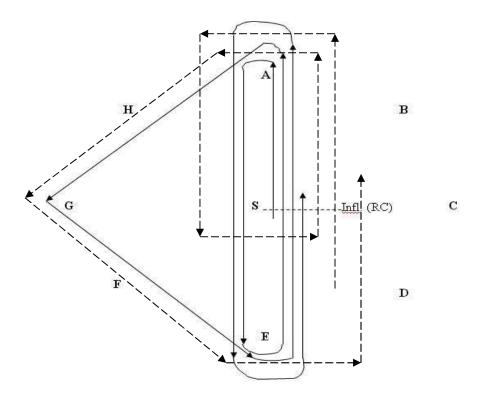


Spinnaker and Multi's Cruising

- P							0.0.0					
Course	Start	1	2	3	4	Finish	Course	Start	1	2	3	Finish
Α	S	Ар	Ер	Ар	Еp	S	Α	S	Ар	Gp	Ep	S
В	S	Вр	Fp	Вр	Fp	S	В	S	Вр	Нр	Fp	S
С	S	Ср	Gp	Ср	Gp	S	С	S	Ср	Ар	Gp	S
D	S	Dp	Нр	Dp	Нр	S	D	S	Dp	Вр	Нр	S
E	S	Ер	Ар	Ер	Ар	S	E	S	Ep	Ср	Ар	S
F	S	Fp	Вр	Fp	Вр	S	F	S	Fp	Dp	Вр	S
G	S	Gp	Ср	Gp	Ср	S	G	S	Gp	Ep	Ср	S
Н	S	Нр	Dp	Нр	Dp	S	Н	S	Нр	Fp	Dp	S

Course 3: Long Modified Olympic = 16.02 nm spin/multi, 8.5 nm cruising

Example is of Course 3A with N wind



Spinnaker and Multi's

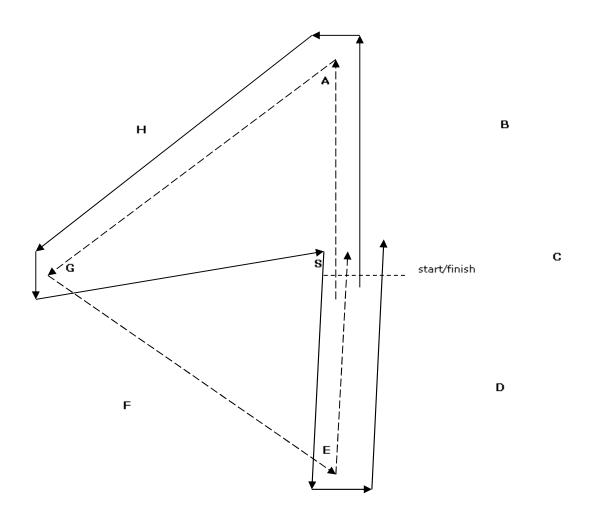
Course	Start	1	2	3	4	5	6	7	Finish
Α	S	Ар	Еp	Ар	Gp	Ер	Ар	Ep	S
В	S	Вр	Fp	Вр	Нр	Fp	Вр	Fp	S
С	S	Ср	Gp	Ср	Ар	Gp	Ср	Gp	S
D	S	Dp	Нр	Dp	Вр	Нр	Dp	Нр	S
E	S	Ер	Ар	Ер	Ср	Ар	Ер	Ар	S
F	S	Fp	В	Fp	Dp	Вр	Fp	Вр	S
G	S	Gp	Ср	Gp	Ep	Ср	Gp	Ср	S
Н	S	Нр	Dp	Нр	Fp	Dp	Нр	Dp	S

Cruising

9							
Course	Start	1	2	3	4	5	Finish
Α	S	Ар	Sp	Ар	Gp	Ep	S
В	S	Вр	Sp	Вр	Нр	Fp	S
С	S	Ср	Sp	Ср	Ар	Gp	S
D	S	Dp	Sp	Dp	Вр	Нр	S
E	S	Ep	Sp	Ep	Ср	Ар	S
F	S	Fp	Sp	Fp	Dp	Вр	S
G	S	Gp	Sp	Gp	Ep	Ср	S
Н	S	Нр	Sp	Нр	Fp	Dp	S

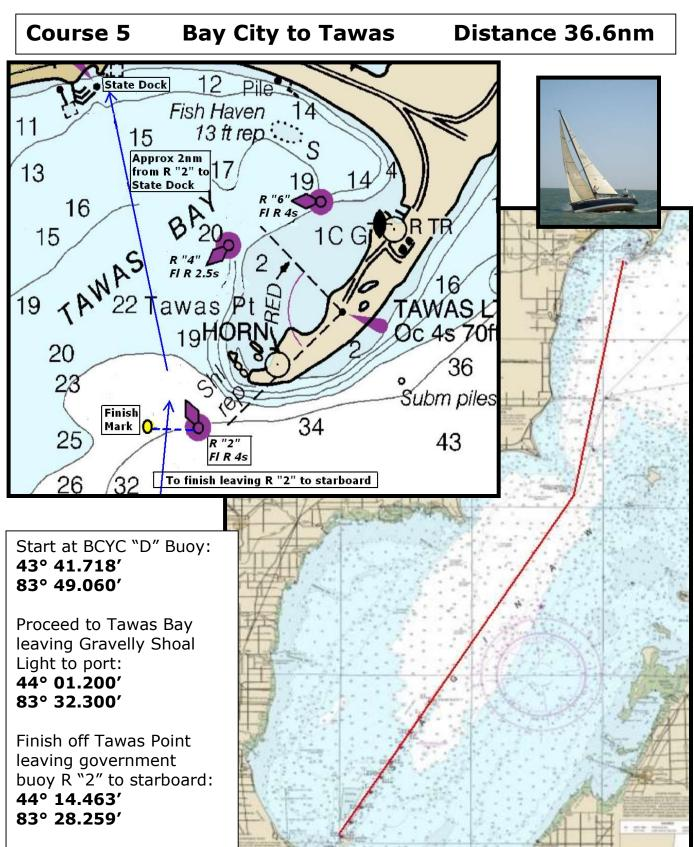
Course 4: Harry A from US Sailing = 6.76 nm spin/multi, 6.0 cruising

Example is course 4A for N wind



Spinnake	r and M	1ulti'	's				Cruising					
Course	Start	1	2	3	4	Finish	Course	Start	1	2	3	Finish
Α	S	Ар	Gp	Ss	Ер	S	Α	S	Ар	Gp	Еp	S
В	S	Вр	Нр	Ss	Fp	S	В	S	Вр	Нр	Fp	S
С	S	Ср	Ар	Ss	Gp	S	С	S	Ср	Ар	Gp	S
D	S	Dp	Вр	Ss	Нр	S	D	S	Dp	Вр	Нр	S
E	S	Ер	Ср	Ss	Ар	S	E	S	Еp	Ср	Ар	S
F	S	Fp	Dp	Ss	Вр	S	F	S	Fp	Dp	Вр	S
G	S	Gp	Еp	Ss	Ср	S	G	S	Gp	Еp	Ср	S
Н	S	Нр	Fp	Ss	Dp	S	Н	S	Нр	Fp	Dp	S

SPECIAL NOTE: Course includes Port (p) AND Starboard (s) roundings!



Finish between R "2" and the inflatable and take your own time. In the absence of an inflatable finish within 100' of R "2".

Course 6 - The Black Hole

Long Course: Start at "D" Buoy **(43°41.718' – 83°49.060')** then to the Black Hole drop buoy **(43°48.800' – 83°52.400')** then to G1 Saginaw River

drop buoy (43°48.800′ – 83°52.400′) then to G1 Saginaw River Chanel Tower (43°48.330′ - 83°43.157′) then finish at "D" Buoy.

Short Course: Start at "D" Buoy (43°41.718' – 83°49.060') then to the Black Hole

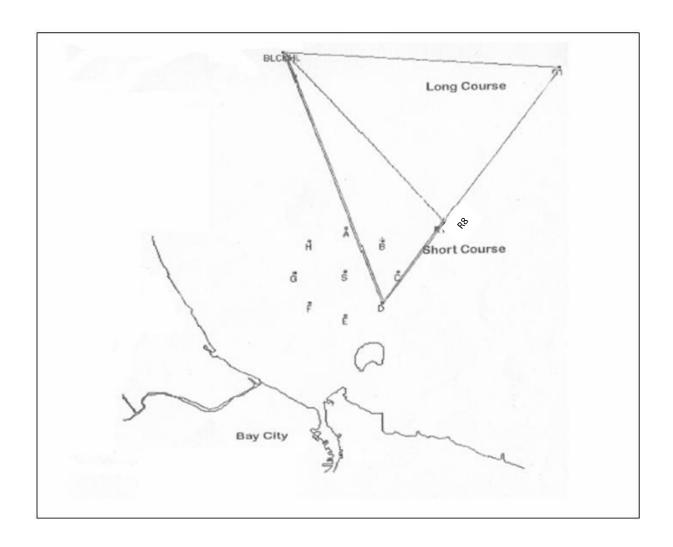
16.7 nm drop buoy **(43°48.800′ – 83°52.400′)** then to R8 Saginaw River

Chanel Tower (43°43.940' - 83°46.997') then finish at "D" Buoy.

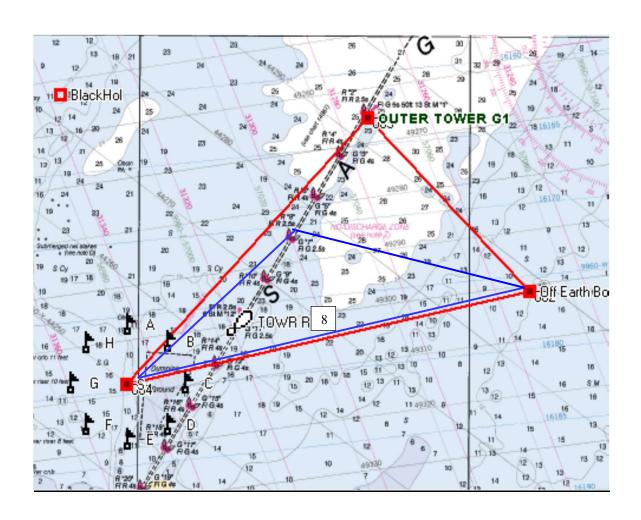
Bearings (TRUE): From D to Black Hole drop buoy is 341°

From Black Hole drop buoy to G1 is 94° From Black Hole drop buoy to R8 is 141°

From G1 to D is 213° From R8 to D is 214°



Course 7 - Morley/Bickel Memorial Edge of the Earth Race



Spinnaker Course Length: 21.8nm Cruising Course Length: 19.2nm

Spinnaker Course (in red) From to Distance& Bearing

From S to Edge of Earth Buoy is 9.0nm, bearing 77° True From Edge of Earth Buoy to G1 Tower is 5.1nm, bearing 316° True From G1 Tower to S is 7.7nm, bearing 223° True

Cruising Course (in blue) From to Distance & Bearing

From S to Edge of Earth Buoy is 9.0nm, bearing 77° True From Edge of Earth Buoy to R8 is 5.4nm, bearing 282° True From R8 to S is 4.8nm, bearing 228° True

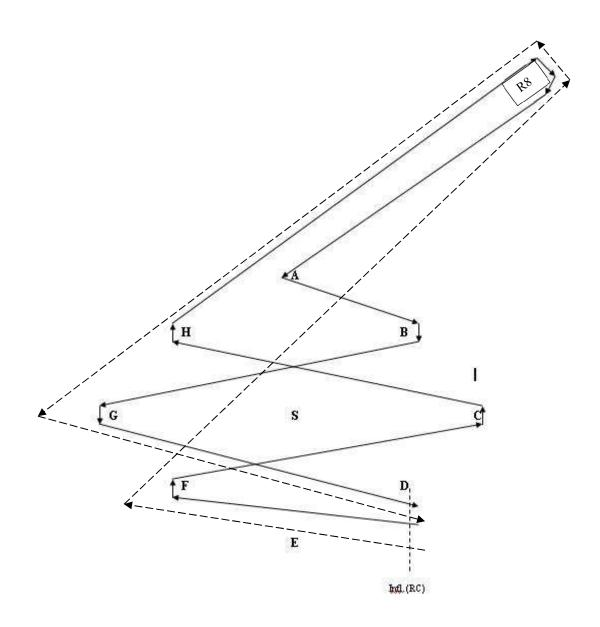
Buoy Coordinates

Edge of The Earth Buoy R8 43° 44.607′ N 43° 45.740′ N 83° 38.171′ W 83° 45.467′ W

<u>Course 8</u>- Foredeck Challenge = 17.6 nm spin/multi, 11.9 nm cruising

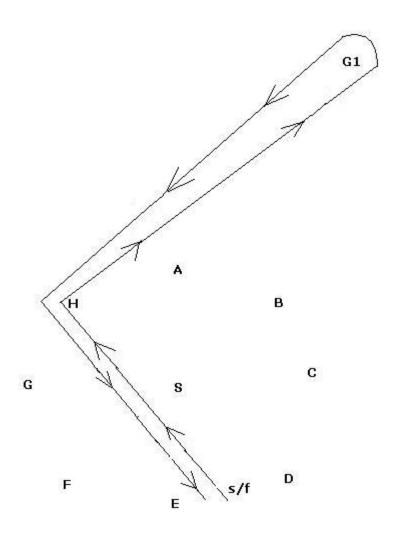
Spin & Multi Course - Start at "D" proceed to "F" (stbd), "C" (port), "H" (stbd), "R8" (stbd), "A" (port), "B" (stbd), "G" (port), Finish at "D".

Cruising Course- Start at "D" proceed to "F" (stbd), "R8" (port), "G" (port), Finish at "D".



Course 9 - G1 Tower Race - 20nm

Start at "E", proceed to "H" (stbd), "G1" (port), "H" (port), Finish at "E".

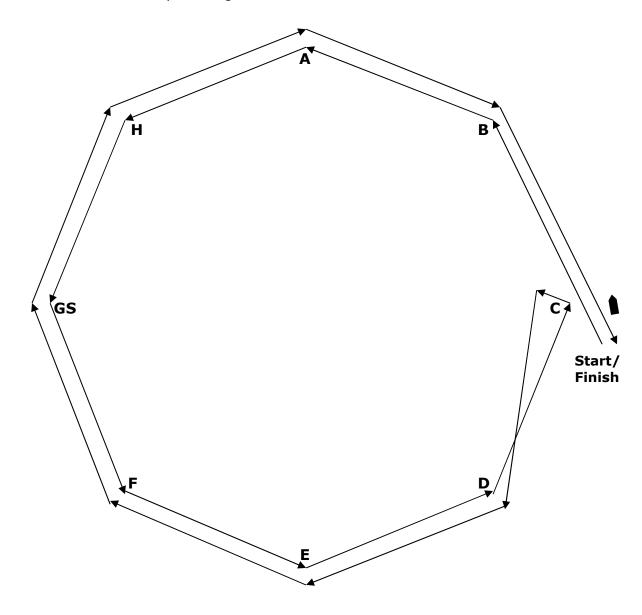


Course 10 – Circumnavi Drag Race

The Starting, Finishing, and Turning mark will be either "C", "D", or "E". The example as shown has the start, finish, and turning mark at "C".

Short Course7.7 nm - Start at "C" proceed to "B" - "A" - etc. around the circumference of the course finishing at "C".

Long Course15.3 nm - Start at "C" proceed to "B" - "A" - etc. around the circumference of the course leaving all marks to port. Round "C" to port and reverse course around the same buoys leaving all marks to starboard. Finish at "C".

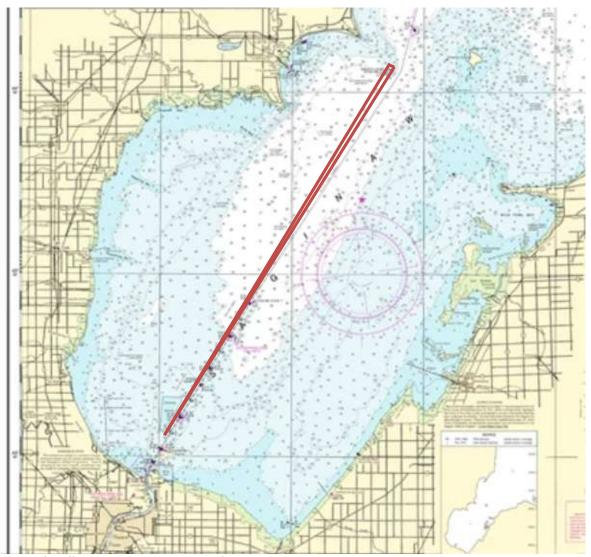


Course 11 Gravelly Shoals Race Distance 45.2nm

Start at BCYC "D" Buoy: **43° 41.718' N 83° 49.060' W**

Proceed to Gravelly Shoal Light to port: 44° 01.200' N 83° 32.300' W

Finish at BCYC "D" Buoy



Note: Diagram is for illustrative purposes only.